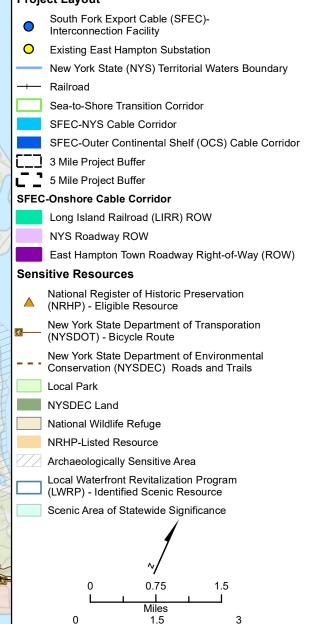


DVR J:\17018 Deepwater SFWF Article VII\Graphics\Figures\Article VII Exhibits\MXD\17018_Article VII_Figure 2-3-1_Location of Facilities on USGS Mapping_p1.mxd jmarchner 7/16/2018 1:29:18 PM

Legend Project Layout



Source

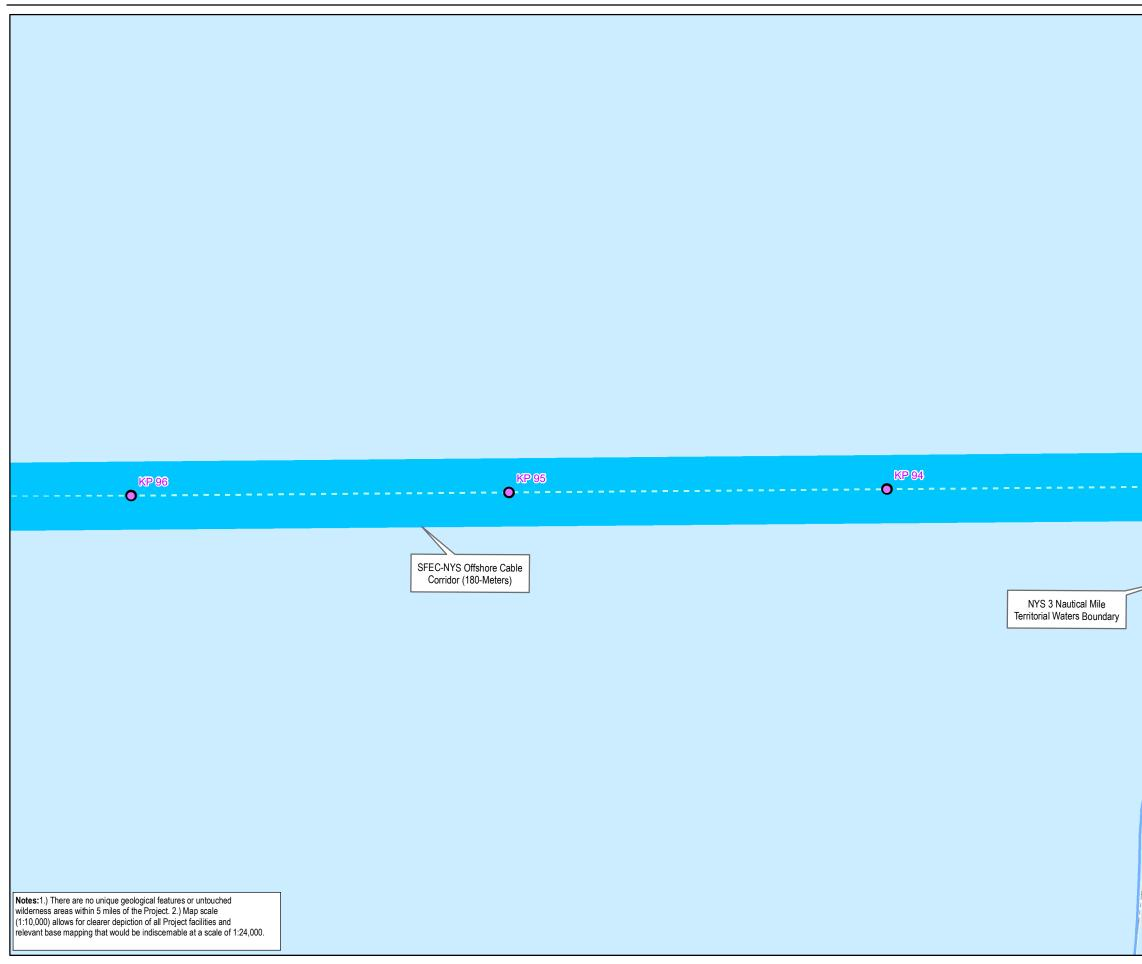
NRHP-Eligible Resources are from a historical survey by EDR (06/2017). NRHP- Listed Resources are from New York State Office of Parks, Recreations and Historic Preservation (NYSOPRHP), (03/2016), NYSDOT Bicycle Route is from NYSDOT (3/2017), The Scenic Area of Statewide Significance is from NYS GIS Clearinghouse (11/2014). Local Parks are from the NYS Office of Cyber Security (1/2005). NYSDEC Lands are from NYSDEC (7/2013). LWRP - Identified Scenic Resource from NYS Department Of State (NYSDOS) (12/2017). NYSDEC Roads and Trails from NYSDEC (1/2006). National Wildlife Refuge from USFWS (12/2017). Archaeologically Sensitive Areas are from the NYSOPRHP Cultural Resources Information System (CRIS) (3/2017). Basemap: "USGS Topo Base Map" displayed via the USGS Topo Map Server.

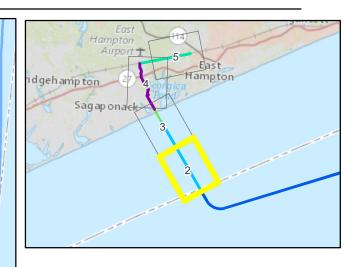
Kilometers

SOUTH FORK WIND FARM

Page 1 of 5 7/16/2018







Legend Project Layout

- Offshore Kilometer Point
- SFEC-NYS Cable Route
- SFEC-Outer Continetal Shelf (OCS) Cable Route
- SFEC-NYS Cable Corridor

SFEC-OCS Cable Corridor



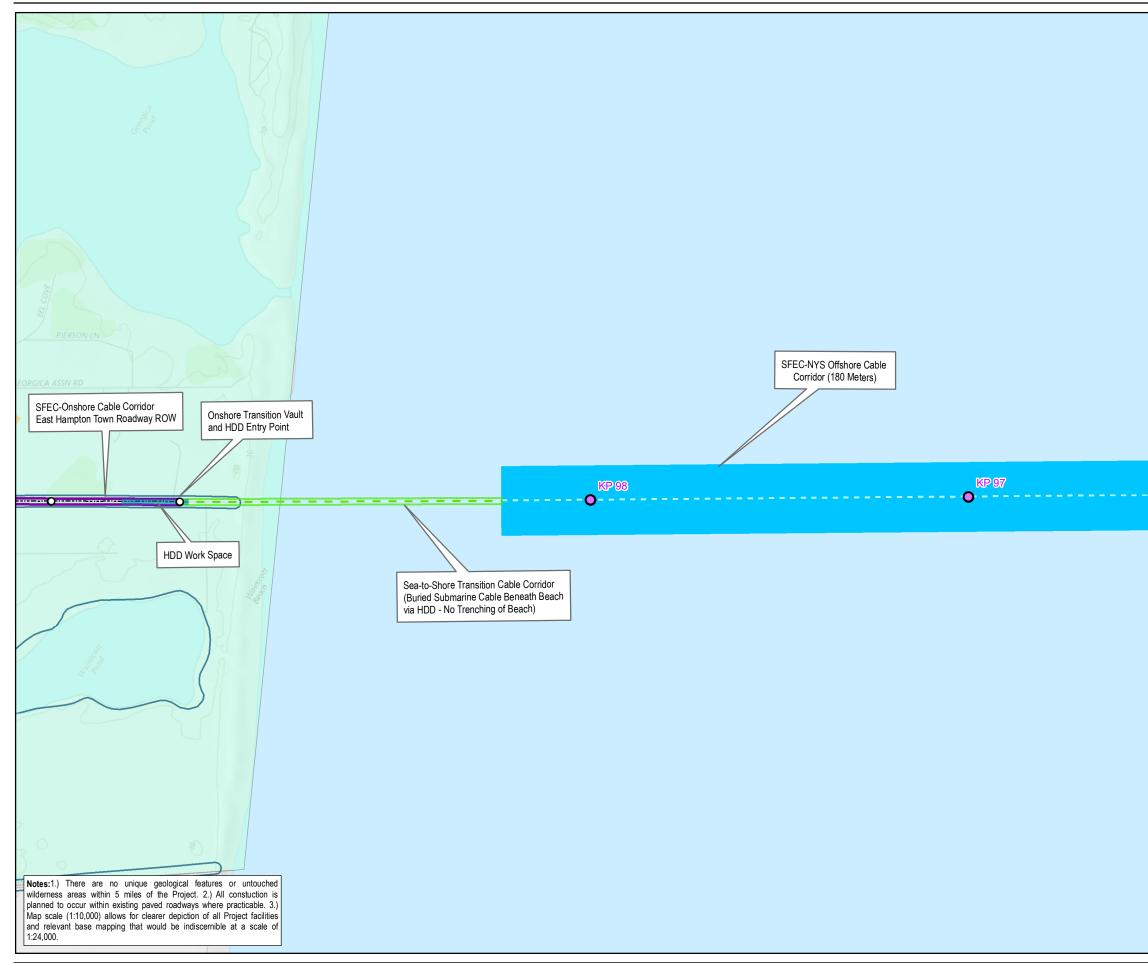
Source

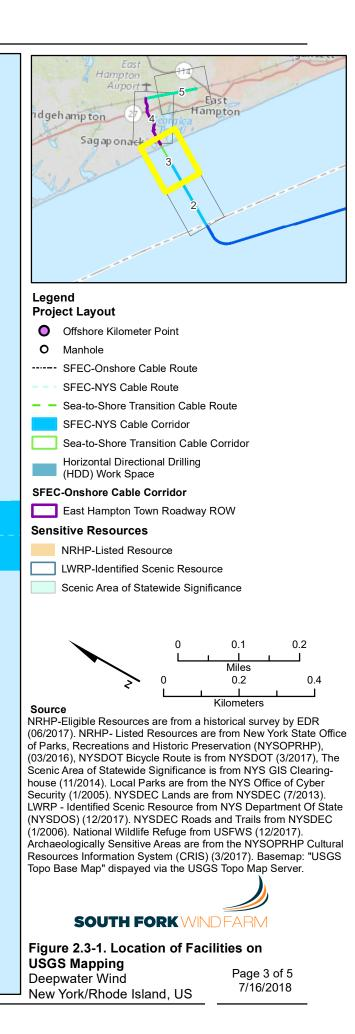
NRHP-Eligible Resources are from a historical survey by EDR (06/2017). NRHP- Listed Resources are from New York State Office of Parks, Recreations and Historic Preservation (NYSOPRHP), (03/2016), NYSDOT Bicycle Route is from NYSDOT (3/2017), The Scenic Area of Statewide Significance is from NYS GIS Clearinghouse (11/2014). Local Parks are from the NYS Office of Cyber Security (1/2005). NYSDEC Lands are from NYSDEC (7/2013). LWRP - Identified Scenic Resource from NYS Department Of State (NYSDOS) (12/2017). NYSDEC Roads and Trails from NYSDEC (1/2006). National Wildlife Refuge from USFWS (12/2017). Archaeologically Sensitive Areas are from the NYSOPRHP Cultural Resources Information System (CRIS) (3/2017). Basemap: "USGS Topo Base Map" displayed via the USGS Topo Map Server.

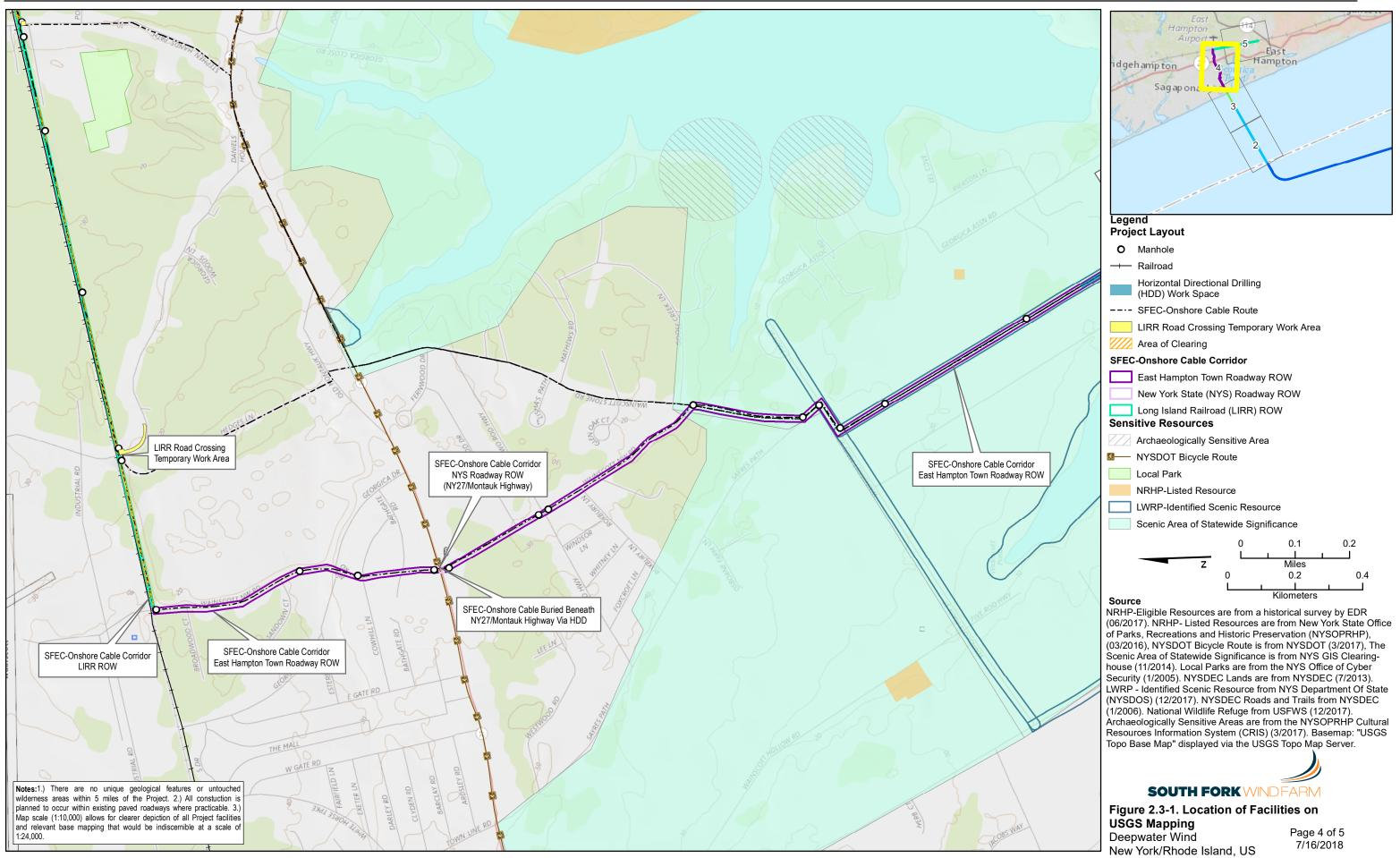


Figure 2.3-1. Location of Facilities on USGS Mapping Deepwater Wind New York/Rhode Island, US

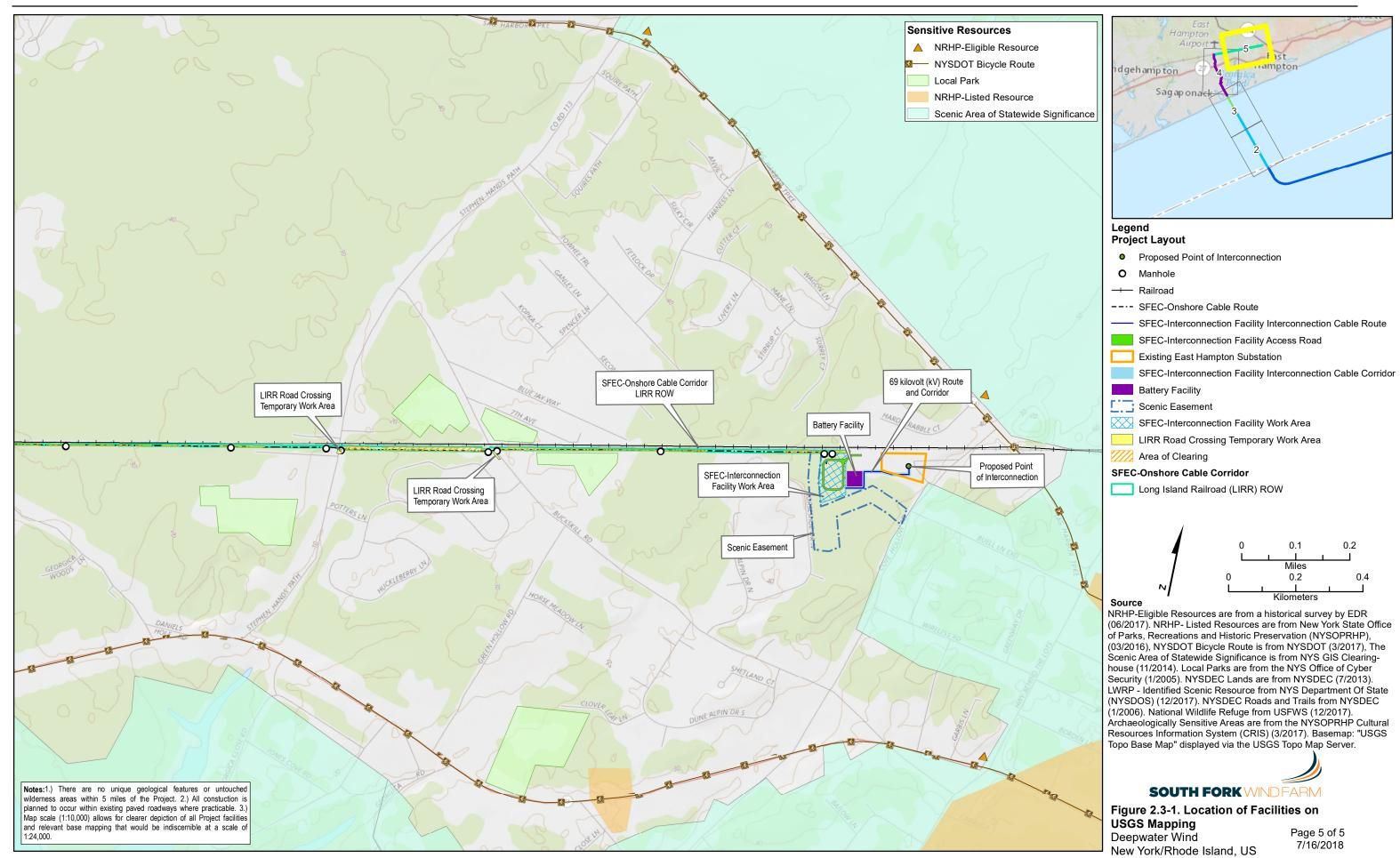
Page 2 of 5 7/16/2018







DVR J:\17018 Deepwater SFWF Article VII\Graphics\Figures\Article VII Exhibits\MXD\17018_Article VII_Figure 2-3-1_Location of Facilities on USGS Mapping_p4.mxd jmarchner 7/16/2018 9:27:54 AM



DVR J:\17018 Deepwater SFWF Article VII\Graphics\Figures\Article VII Exhibits\MXD\17018_Article VII_Figure 2-3-1_Location of Facilities on USGS Mapping_p5.mxd jmarchner 7/16/2018 9:35:39 AM